CENTENNIAL

WATER AND SANITATION DISTRICT

12/22/2022

Merlin Klotz Douglas County Clerk and Recorder 301 Wilcox Street Castle Rock, CO 80104

Lisa Frizell County Assessor 301 Wilcox Street Castle Rock, CO 80104

Jack Twite Elections Division 125 Stephanie Place Castle Rock, CO 80109

RE: Centennial Water and Sanitation District Boundary Map

In accordance to CRS §32-1-306, we are providing the district's boundary for filing.

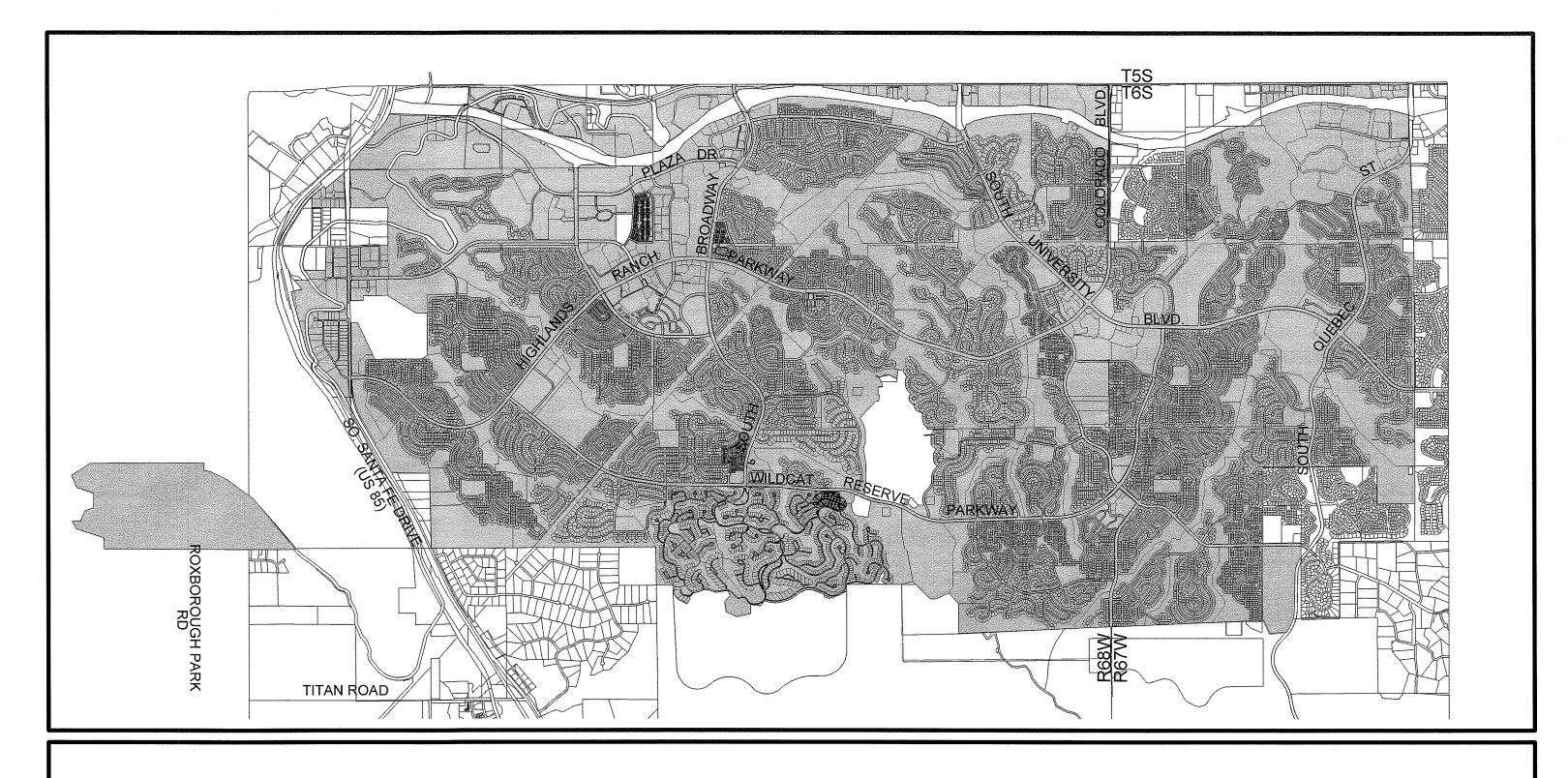
Sincerely,

Stacy Smith

Executive Assistant

720-240-4921





Centennial Water and Sanitaion District



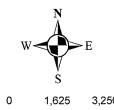
CWSD

LGID 18025 - 39°32'53.23" N, 104°58'26.21" W

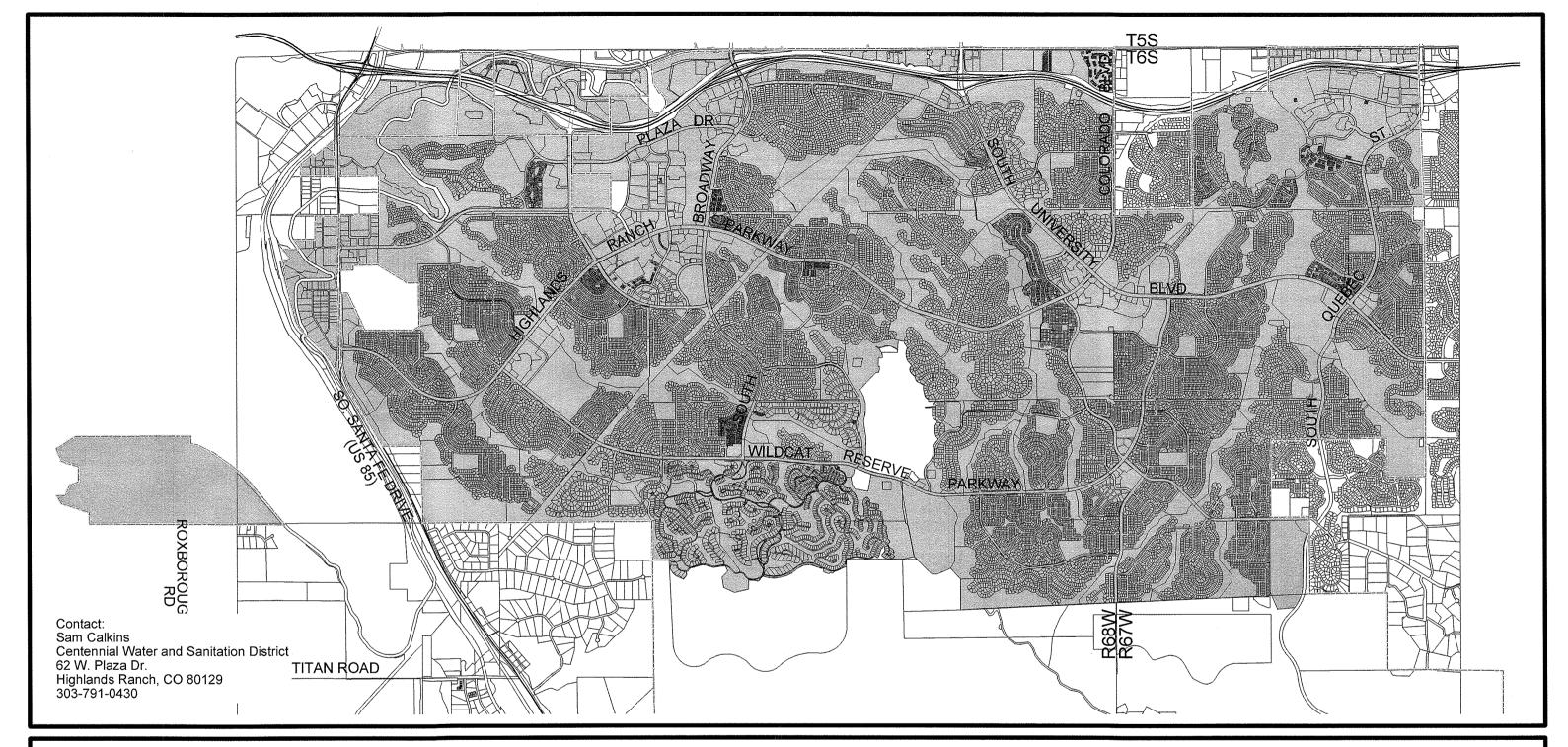


I certify that the boundaries depicted on this map are correct

Sam Calkins CWSD General Manager 62 Plaza Drive Highlands Ranch, CO 80129 303-791-0430



January 1, 2023





Boundary Map Centennial Water and Sanitation District Tax Authority # 4058

LGID 18025 - 39°32'53.23" N, 104°58'26.21" W

Centennial Water and Sanitation District

